

#### WMPA18-0005, WRZA18-0005 - Mario Road

### Master Plan Amendment and Regulatory Zone Amendment in Verdi

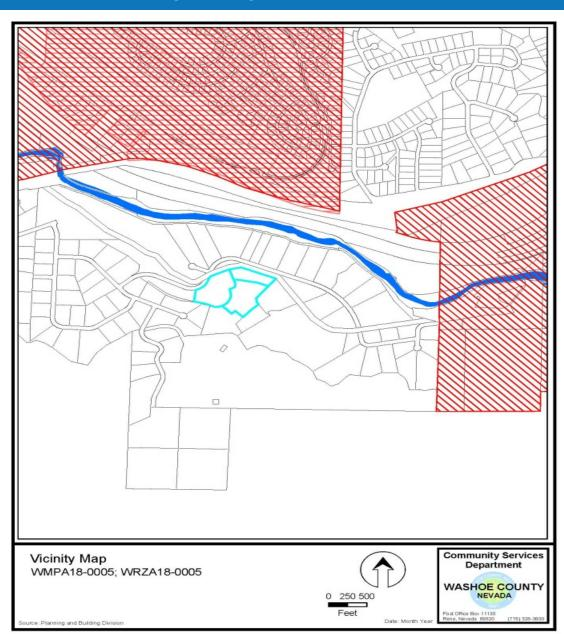
- Swapping ½ acre of regulatory zone and master plan category.
- Master Plan Category being swapped Rural Residential (RR) and Suburban Residential (SR)
- Regulatory Zone being swapped Low Density Suburban (LDS) and High Density Rural (HDR)
- No increase in allowed lots/homes, or intensification of use





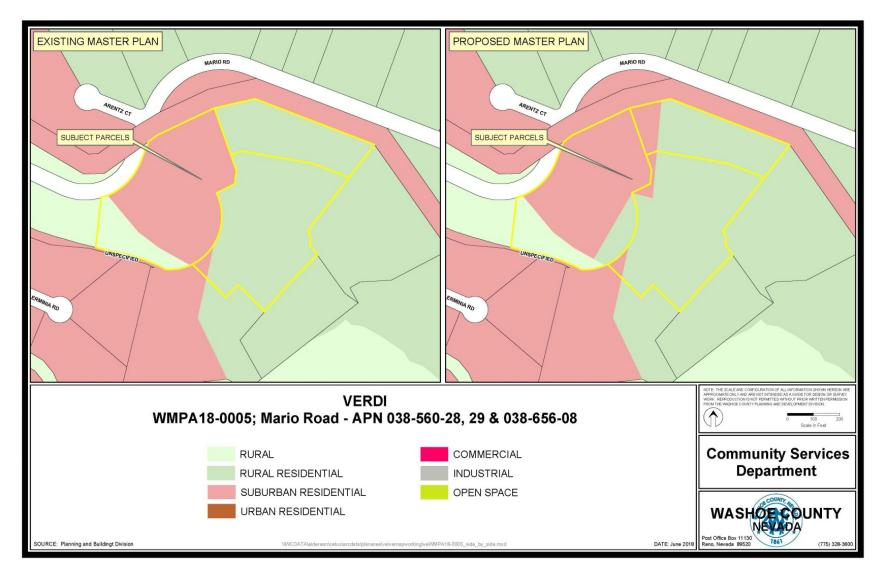
### **Vicinity Map**

- 0 ErminiaRoad; 0 MarioRoad
- South of Interstate 80



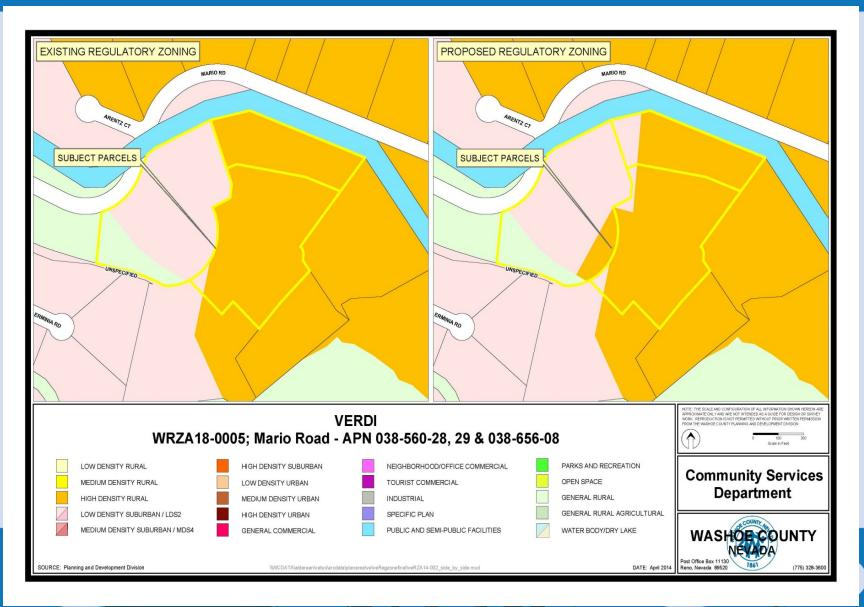


#### **Master Plan Category Map**





### **Regulatory Zone Amendment Map**





### Compatibility

- All Master Plan Categories and Regulatory Zones currently exist on the property.
- High Density Rural has a High Compatibility with Low Density Suburban Regulatory Zone
  - LDS allows for one (1) dwelling unit per acre
  - HDR allows for one (1) dwelling unit per 2.5 acres



# Citizen Advisory Board

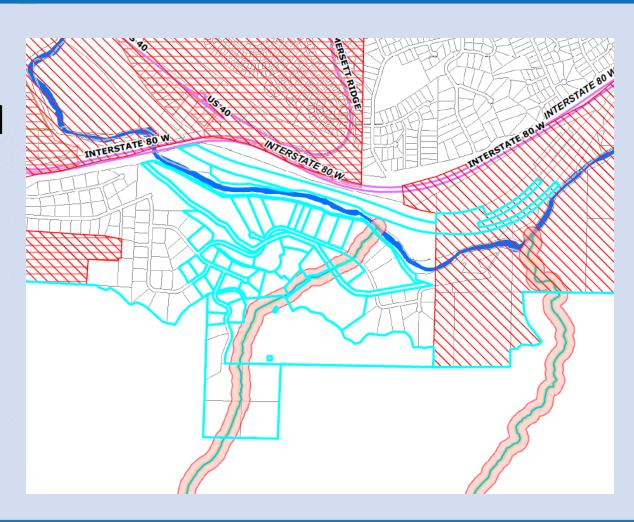
### West Truckee Meadows/Verdi Township

- -Presented at the June 18, 2018 meeting
  - Discussion regarding layouts, notice, and further review.
  - Concern expressed on whether or not this was an attempt to increase density.



# **Notice**

32 PropertyOwners Noticed





## WMPA18-0005, WRZA18-0005 – Mario Road

 Staff recommends approval with conditions for both applications.



## **Motion**

"Move to affirm the findings of the Planning Commission for WMPA18-0005 and WRZA18-0005 as outlined in the staff report and (1) Adopt an amendment to the Washoe County Master Plan, Verdi Area Plan to adjust the boundaries of the existing Rural Residential (RR) and Suburban Residential (SR) master plan categories, by swapping the categories (0.49 acres) applicable to two portions of the property; and (2) Similarly swap the current regulatory zones of 0.49 acres from Low Density Suburban (LDS) to High Density Rural (HDR), and 0.49 acres of property from High Density Rural (HDR) to Low Density Suburban (LDS)."

"I further move to authorize the Chair to sign the two resolutions to adopt the amendments to the Verdi Area Plan Map and Regulatory Zone Map, after a determination of conformance with the Truckee Meadows Regional Plan by the Truckee Meadows Regional Planning Commission."